What's useful about mapping?

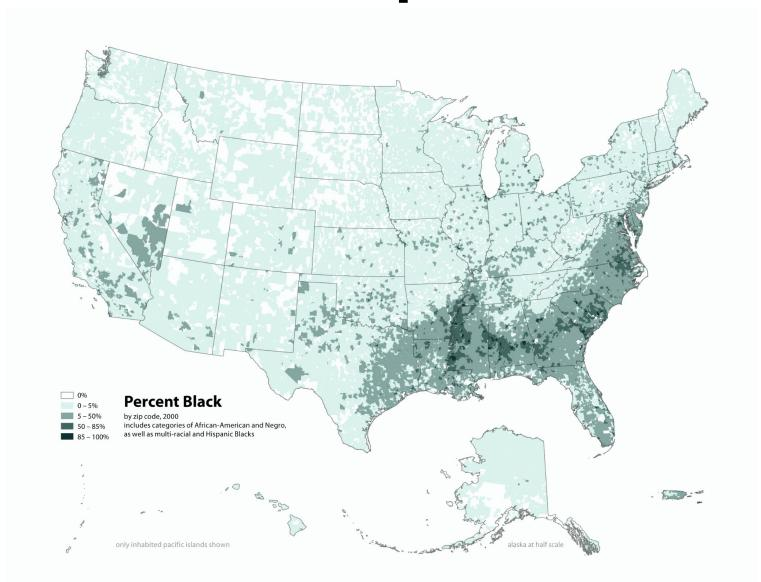


Intent matters most in mapping

Your map form depends on what you want to show

Common types of maps

Choropleth



Choropleth

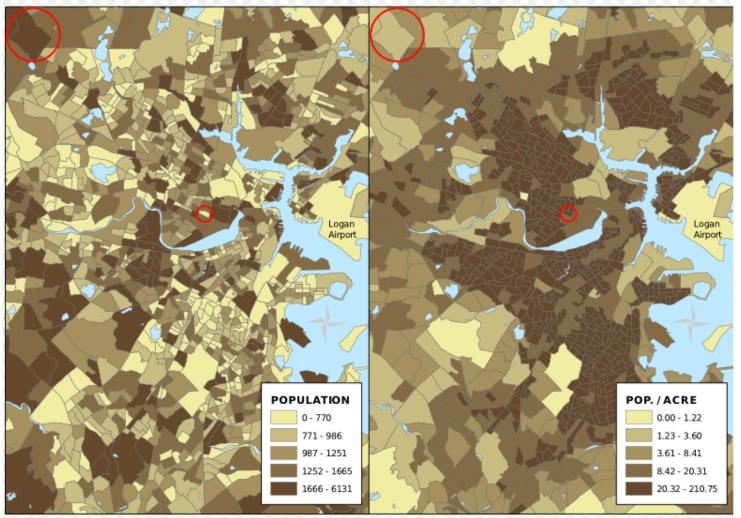
Good for:

- Showing normalized change or variation
- Highlighting areas

Common mistakes:

- Not so meaningful with small geographies
- Easy to misinterpret
- Forgetting to normalize

Total Population of 2000 Census Block Groups Population Density of 2000 Census Block Groups



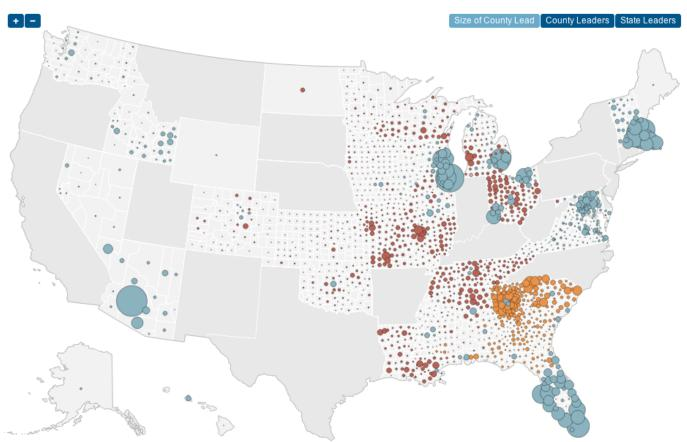
From Wikipedia.

Proportional circles

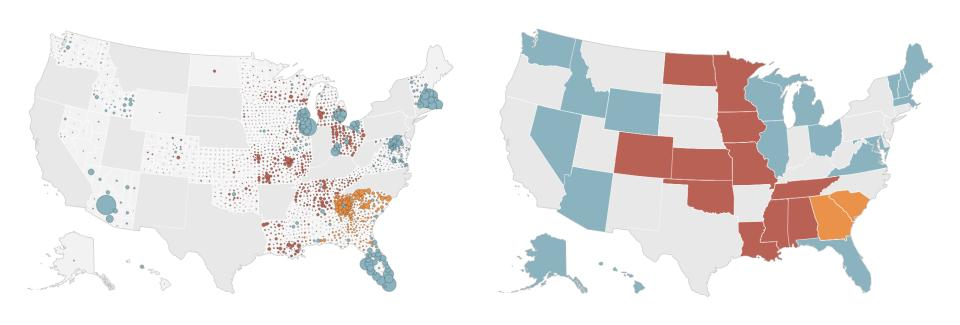
Rick Santorum's Race

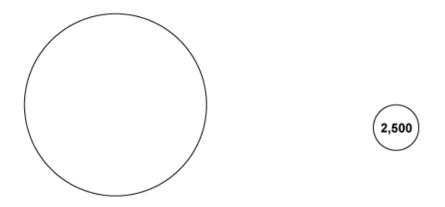
Rick Santorum suspended his campaign Tuesday. In primaries and caucuses, Mr. Santorum carried much of the rural Midwest and South, and had heavy support from evangelical voters and the most conservative voters.

■ Mitt Romney 661 delegates | ■ Rick Santorum 285 | ■ Newt Gingrich 136 | ■ Ron Paul 51

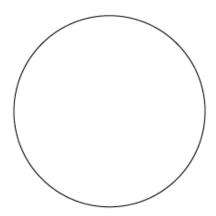



Circles vs. choropleths





What value does each circle represent?



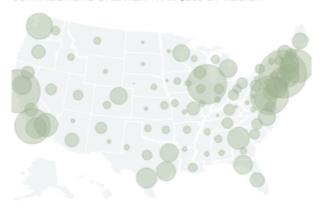


Barack Obama \$196,900,097

Mr. Obama ended March with 10 times the cash on hand as Mr. Romney.

Mr. Obama continued to bring in large totals from coastal and urban areas.

CONTRIBUTIONS GREATER THAN \$200 BY REGION



Mitt Romney

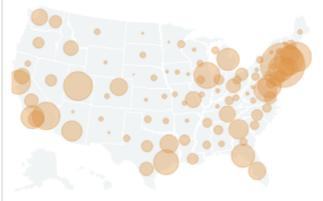
\$87,452,399

1st of 9 Republican Candidates* as of March 31, 2012

The presumptive nominee, Mr. Romney ended March with \$10 million in cash.

As in 2008, Mr. Romney did well in urban area and his bases of Massachusetts and Utah.

CONTRIBUTIONS GREATER THAN \$200 BY REGION



Proportional circles

Good for:

- Accurately showing full range of data
- Geographies of varying sizes
- Raw numbers

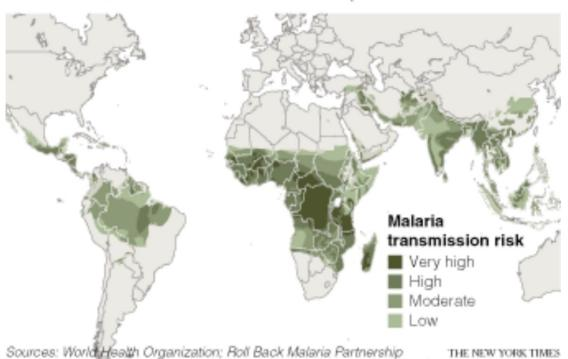
Common mistakes:

- Hard for normals to interpret
- Can be a proxy for population
- Not so exciting without lots of variation

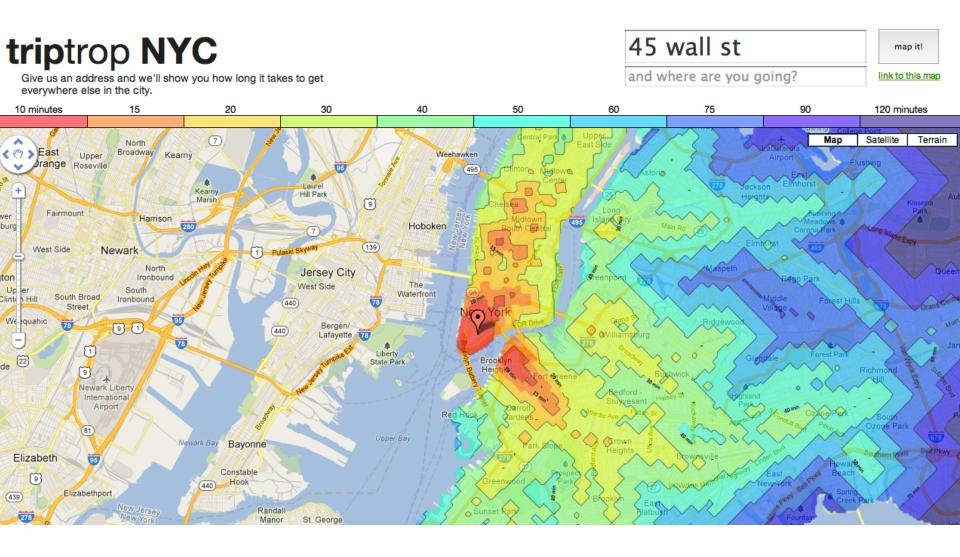
"Heat" maps

A Persistent Disease

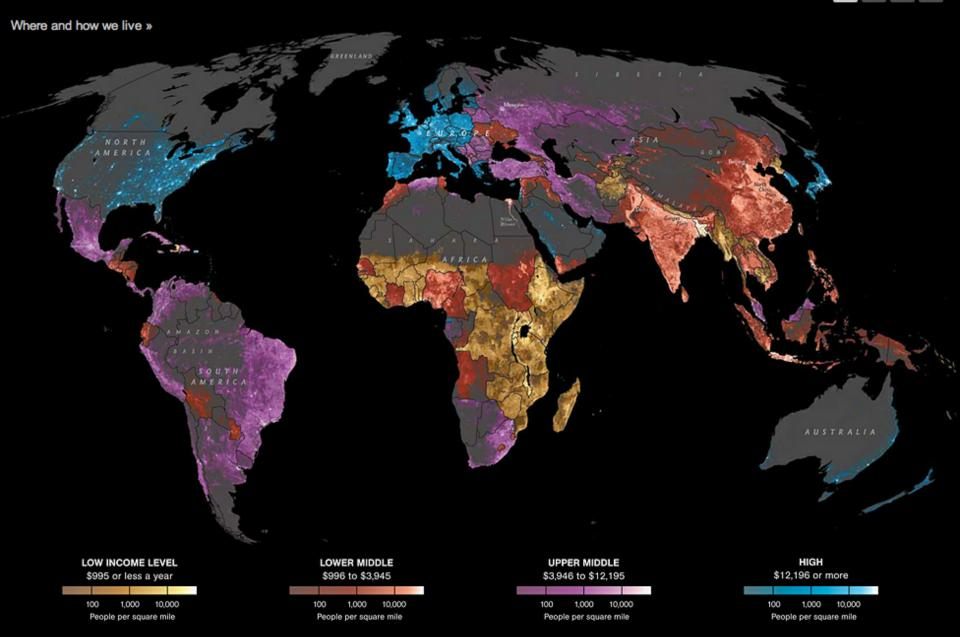
Malaria has been squeezed globally from both north and south, but remains endemic across much of the tropics.



"Heat" maps



The World of Seven Billion



"Heat" maps

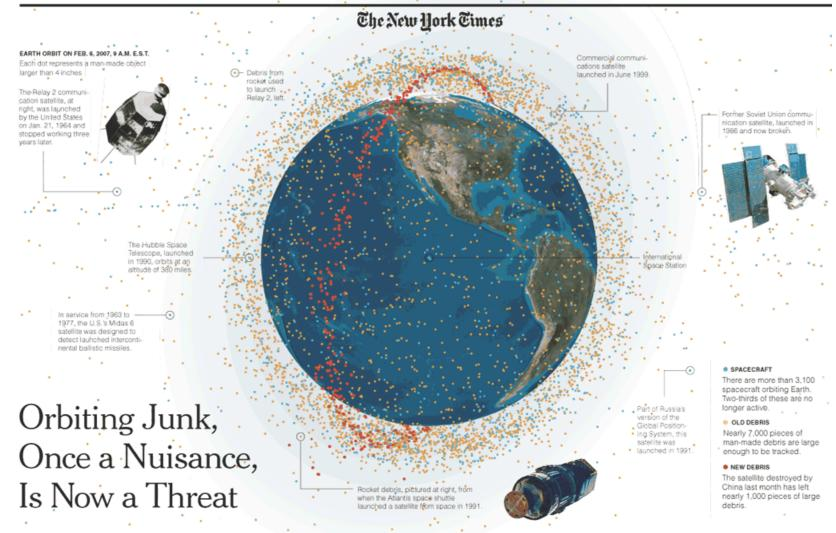
Good for:

- Showing concentrations
- Emphasizing the data, when data doesn't match existing boundaries

Common mistakes:

 Make sure colors and breaks are meaningful and thought out

Science Times



NEW DEBRIS ON JAN. 11, 2007

The remnants from the Chinese satellite are quickly dispersing in Earth's orbit. More than half the spacecraft in orbit now pass through its debris field.

Dot maps

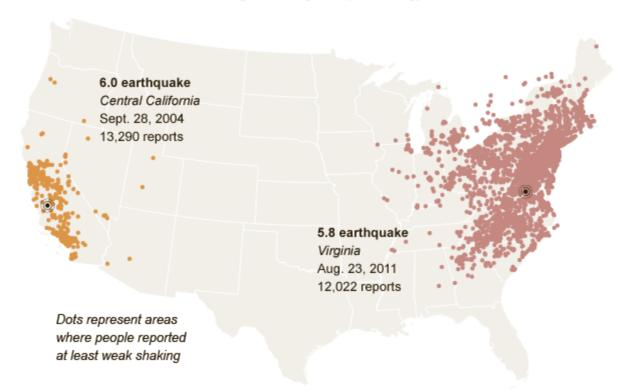
Good for:

- Showing density and distribution
- Geography that can't be easily grouped
- Showing single incidents or events
- If exact coordinates are important to your map

Dot maps

Comparing the extent of the shaking

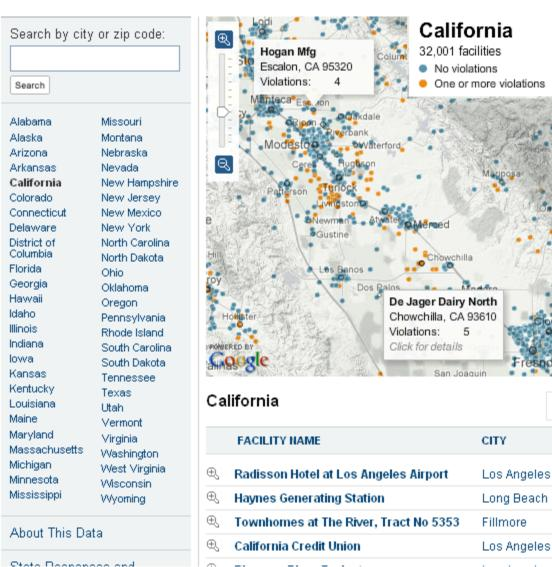
Though less frequent, earthquakes on the East Coast can typically be felt over a much larger area than those with a similar magnitude on the West Coast. The bedrock in California, for example, is fractured, causing seismic waves that travel through it to dissipate faster. In the eastern half of the United States, the bedrock is less fractured and stronger, allowing earthquake energy to travel farther.





A series about the worsening pollution in American waters and regulators' response

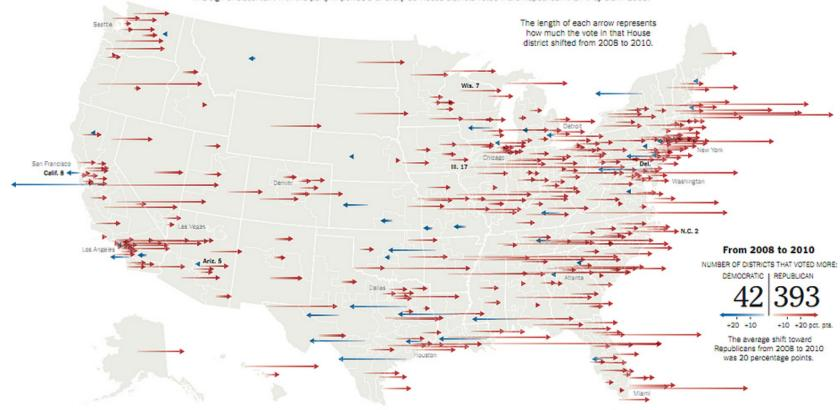
€ Compare enforcement records around the nation | ● Data and comments from the states



Other types of maps

Districts Across the Country Shift to the Right

In a sign of discontent with the party in power, 9 of every 10 House districts voted more Republican than they did in 2008.



While Republicans increased their share of the vote in California 8, Nancy Pelosi's lead still increased in the absence of a strong third-party candidate.

Arizona 5 shifted right about 20 points — enough to switch the seat to Republicans. David Schweikert defeated the Democrat he lost to in 2008.

The shift in Wisconsin 7 was about average for an open race. Here, Sean P. Duffy, a Republican district attorney, won by 8 percentage points. One of the largest shifts was in Illinois 17, where Republican Bobby Schilling, a pizza business owner, beat Phil Hare, a two-term Democratic incumbent.

Only a few districts voted more Democratic. In **Delaware**, the shift helped John Carney defeat Glen Urquhart for the seat held by Michael N. Castle since 1993. Renee Ellmers delivered one of the Republican Party's narrowest gains in North Carolina 2, a district that Democrats won by 36 percentage points in 2008.



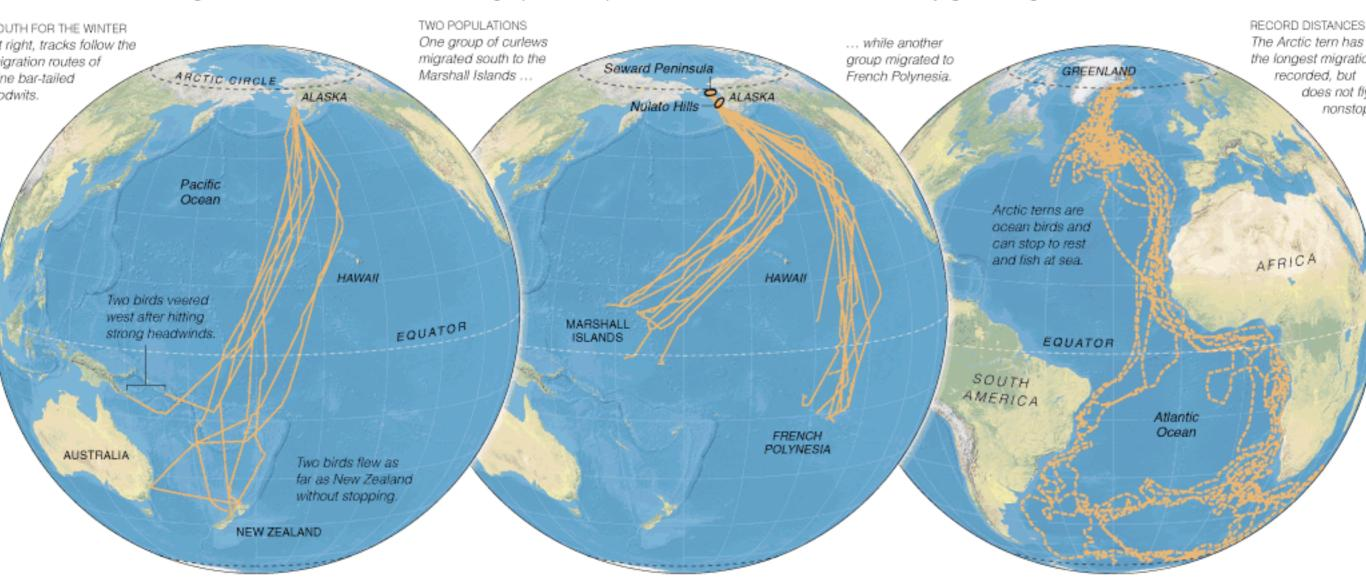
esearchers studying the migration of bar-tailed godwits surgically aplanted nine of the birds with battery-powered satellite transmitters, and found that the birds flew nonstop for distances of up to 7,100 iles from Alaska to their winter grounds in the South Pacific.



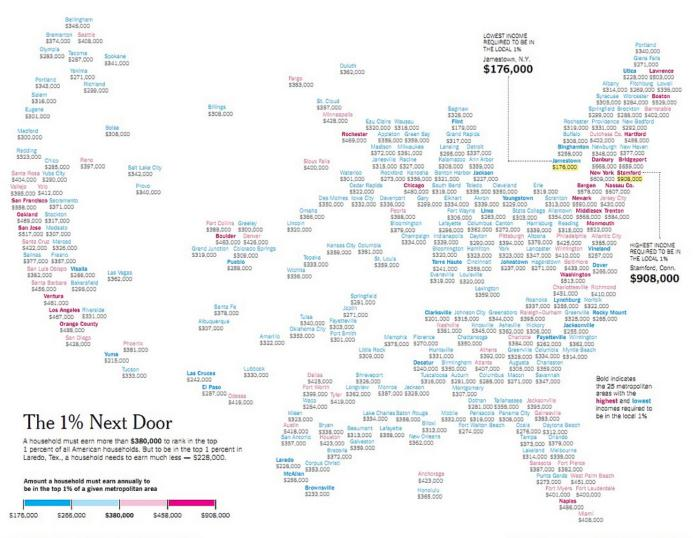
A protruding antenna is visible in the above photo of a bristled-thighed curlew, one of several birds from two populations in different areas of Alaska that were implanted with transmitters. Researchers found that each group flew nonstop to a different chain of Pacific islands.



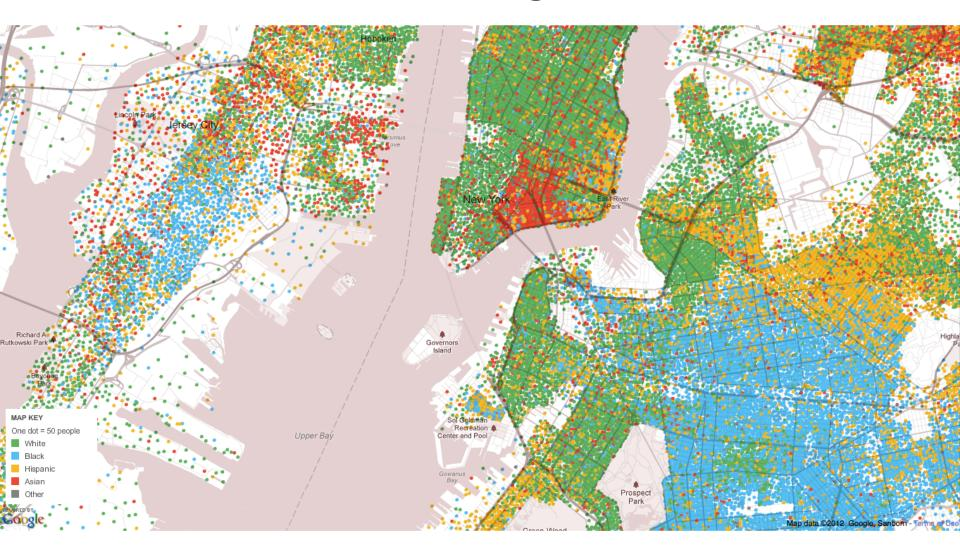
Birds that are too small to carry an implant can be tracked with geolocators, tiny devices that record changing light levels. Tagged Arctic terns spent weeks diving for fish in the North Atlantic before flying south along the coast of Africa or South America.



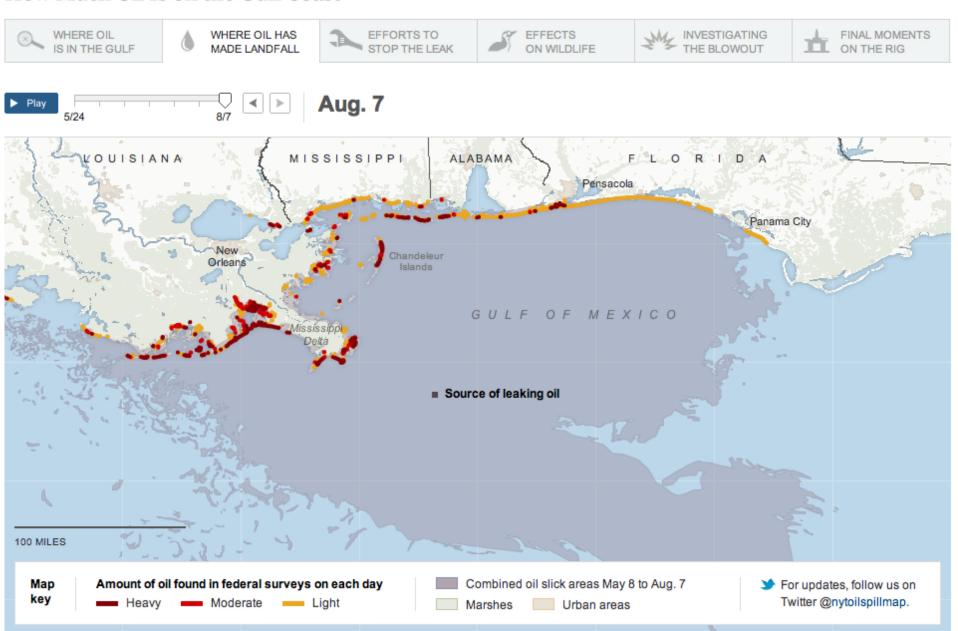
Text maps



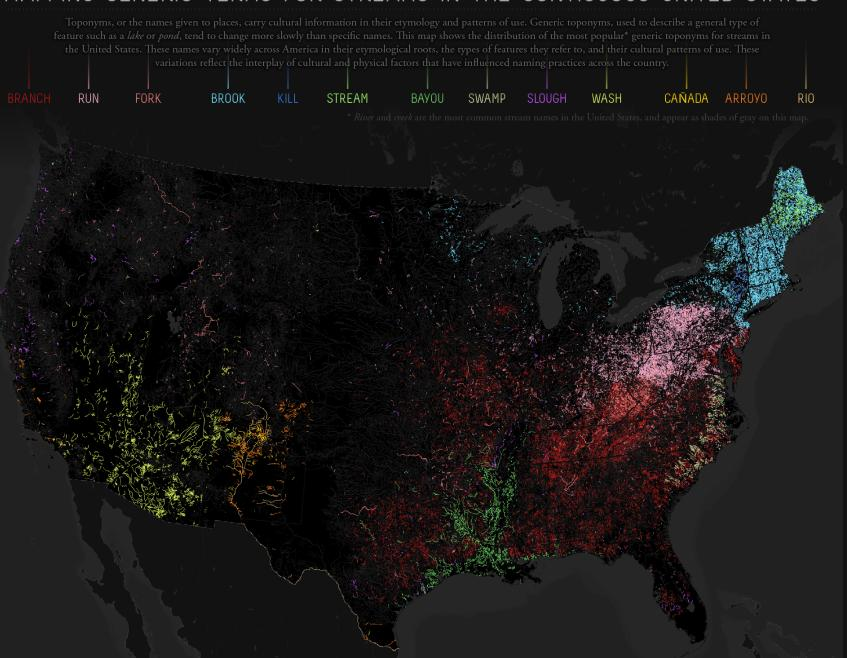
Dot-density maps




How Much Oil Is on the Gulf Coast



MAPPING GENERIC TERMS FOR STREAMS IN THE CONTIGUOUS UNITED STATES

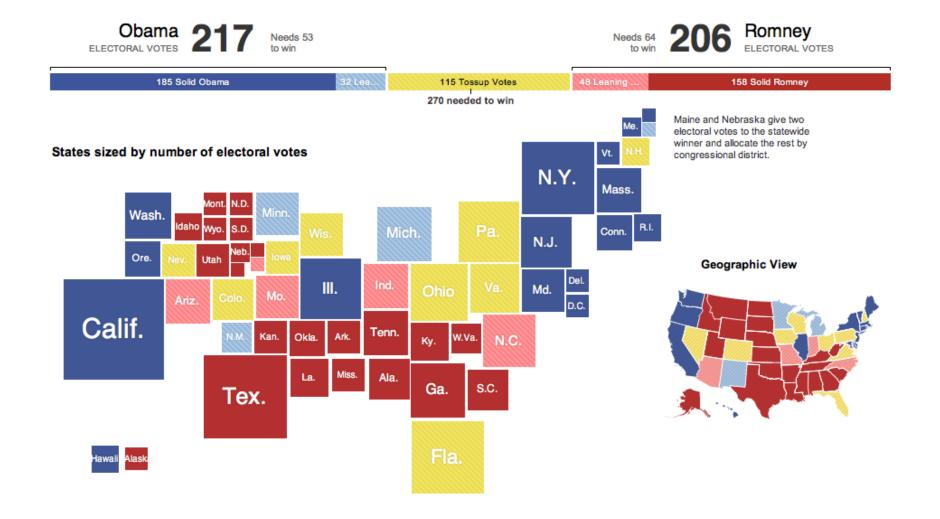




Source: Arlen F. Chase, Diane Z. Chase and John F. Weishampel, University of Central Florida

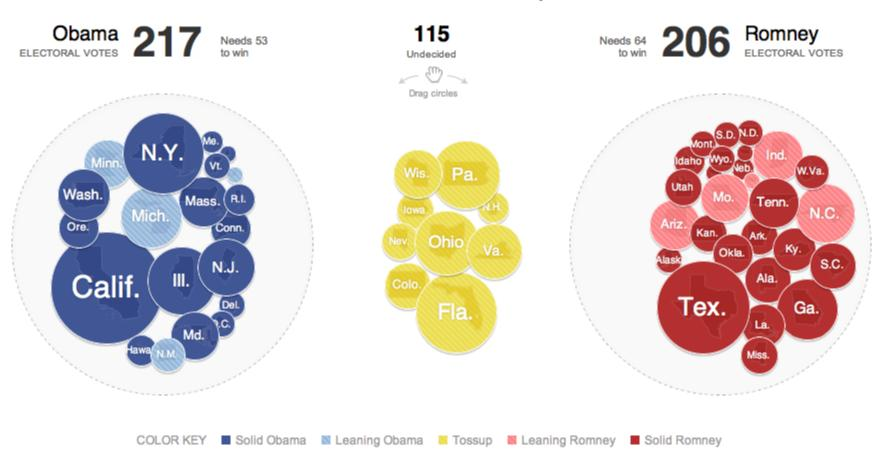
THE NEW YORK TIMES; IMAGES COURTESY OF CARACOL ARCHAEOLOGICAL PROJECT

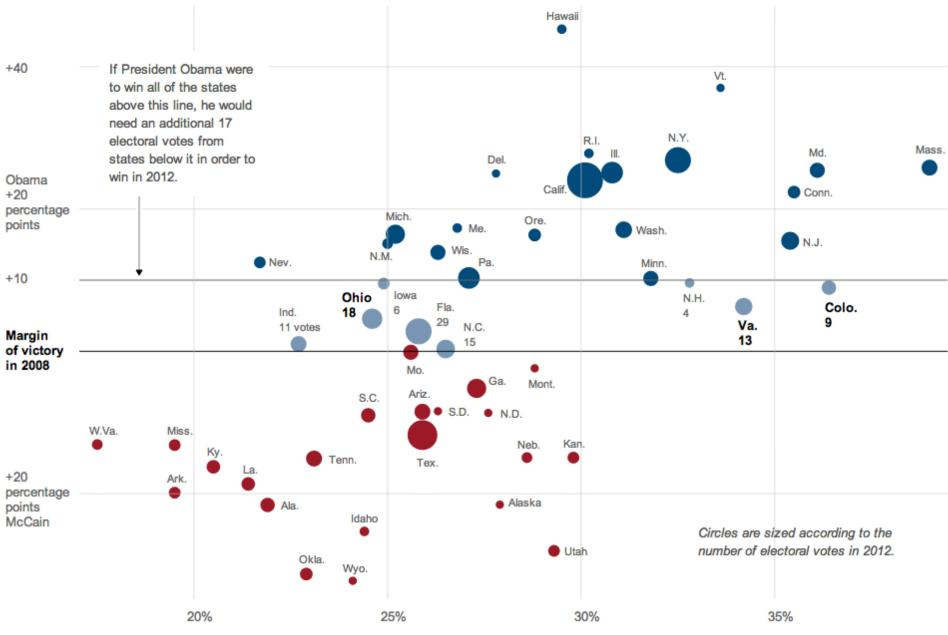
Cartograms



Maps don't have to be maps

The Tossups If you put the solid and leaning Democratic or Republican states into opposing bins, there are nine states where the election is likely to be decided.





Percentage with bachelor's degrees or higher